Intersection Vehicle Traffic Count Data



Major Road:ADMIRALS RDMinor Road:GORGE RD WESTMunicipality:District of Saanich

File Name: Admirals Rd and Gorge Rd West - March 2024

Location #: TIN001108 **Count ID:** 2024001

Date: March 5, 2024

Day-of-week: Tuesday

Intersection Type: 3-leg
Signalized: Yes

Weather: Partly Cloudy, 5°

Vehicle Classification: Car, Trucks, Pedestrian, Bikes

Time of Day	Start	End	Duration
AM	7:30	9:30	2:00
MD	1	ı	-
PM	14:00	18:00	4:00
Total	7:30	18:00	6:00

Notes

Comments

Tue Mar 5, 2024

Full Length (7:30 AM-9:30 AM, 2 PM-6 PM) All Classes (Motorcycles, Lights, Single-Unit Trucks, Articulated Trucks, Buses, Pedestrians, Bicycles on Road, Bicycles on Crosswalk)

All Movements

ID: 1165115, Location: 48.453484, -123.420602,

Site Code: TIN001108



McElhanney

Provided by: McElhanney Kamloops 970 McMaster Way, 310, Kamloops, BC, V2C 6K2, CA

Leg Directio	n	Sidewalk Eastboun		Gorge R Westbox					Admiral: Northbo					Admirals Rd Southbound						
Fime		Арр	Ped*	L	R	U	App	Ped*	Т	R	U	Арр	Ped*	L	Т	U	Арр	Ped*	Int	
inic	2024-03-05 7:30AM	0	2	28	8	0	36	3		36	0	137	0	14	119	0	133	1	30	
	7:45AM	0	5	25	11	0	36	3		35	0	130	3	5	96	0	101	3		
	Hourly Total	0	7	53	19	0	72	6		71	0	267	3		215	0	234	4		
	8:00AM	0	3	28	10	0	38	4		38	0	158	2	11	84	0	95	5		
	8:15AM	0	8		9	0	51	3		27	0	137	4	10	106	0	116	3		
	8:30AM	0	9		15	0	50	1	115	33	0	148	3	10	126	0	136	13	33	
	8:45AM	0	3	33	7	0	40	3		40	0	116	2	12	121	0	133	2	28	
	Hourly Total	0	23	138	41	0	179	11	421	138	0	559	11	43	437	0	480	23	121	
	9:00AM	0	0		10	0	47	0		35	0	129	0	12	80	0	92	0		
	9:15AM	0	3	19	8	0	27	1	88	32	0	120	1	10	65	0	75	0	22	
	Hourly Total	0	3	56	18	0	74	1	182	67	0	249	1	22	145	0	167	0		
	2:00PM	0	4	66	15	0	81	3		48	0	159	4	13	86	0	99	1	33	
	2:15PM	0	4	50	15	0	65	0		38	0	155	8	3	78	0	81	3	30	
	2:30PM	0	3	53	18	0	71	0		39	0	182	15	12	97	0	109	3		
	2:45PM	0	7	62	17	0	79	16		27	0	120	3	11	111	0	122	4	32	
	Hourly Total	0	18	231	65	0	296	19	464	152	0	616	30	39	372	0	411	11	132	
	3:00PM	0	4	64	30	0	94	7	153	40	0	193	8	4	91	0	95	4	38	
	3:15PM	0	4	72	16	0	88	2		47	0	203	4	4	88	0	92	0	38	
	3:30PM	0	6	71	20	0	91	2		35	0	166	2	6	97	0	103	1	36	
	3:45PM	0	3	65	34	0	99	6		27	0	158	3	8	91	0	99	2		
	Hourly Total	0	17	272	100	0	372	17	571	149	0	720	17	22	367	0	389	7	148	
	4:00PM	0	0	56	35	0	91	2		37	0	208	2	9	99	0	108	2	40	
	4:15PM	0	3	66	35	0	101	4	143	33	0	176	2	7	82	0	89	2	36	
	4:30PM	0	6	55	24	0	79	2		34	0	181	4	6	80	0	86	1	34	
	4:45PM	0	2	86	19	0	105	5		25	0	158	0	10	106	0	116	2	37	
		0	11	263	113	0	376	13	594	129	0	723	8	32	367	0		7	149	
	Hourly Total	0	4	57	25	0	82	13	94	32	0	126	3	32	83	0	399 87	0	29	
	5:00PM 5:15PM	0	4	64	20	0	84	3		36	0	120	0	8	88	0	96	3		
	5:30PM	0	2	56		0	74	5		27	0	105	0	3		0	92	1	27	
	5:30PM 5:45PM	0	2	51	18 7	0	58	4	78	25	0	103		9	89 66	0	75	1	23	
			12	228			298				0	454	3	24	326	0	350			
	Hourly Total	0			70	0		13	334	120			6					5		
	Total	0	91	1241	426	0	1667	80	2762	826	0	3588	76	201	2229	0	2430	57	768	
	% Approach	-	-	74.4%	25.6%		-	-	77.0%	23.0%		-	-	8.3%	91.7%	0%	-	-	<u> </u>	
	% Total	0%	-	16.1%			21.7%	-	35.9%	10.7%			-	2.6%	29.0%	0%	31.6%	-		
	Motorcycles	0	_	5	0	0	5	-	7	4		11	-	0	9	0	9	-	2	
	% Motorcycles		-	0.4%	0%		0.3%	-	0.3%	0.5%		0.3%	-	0%	0.4%		0.4%	-	0.39	
	Lights	0	-	1212	393	0	1605	-	2651	806	0	3457	-	174	2134	0	2308	-	737	
	% Lights	-	-	97.7%				-	96.0%	97.6%			-	86.6%	95.7%		95.0%	-	95.99	
	Single-Unit Trucks	0	-	9	14	0	23	-	45	4		49	-	5	38	0	43	-	11	
	% Single-Unit Trucks	-	-	0.7%	3.3%		1.4%	-	1.6%	0.5%		1.4%	-	2.5%	1.7%		1.8%	-	1.59	
	Articulated Trucks	0	-	1	4	0	5	-	22	0	0	22	-	0	10	0	10	-	3	
	% Articulated Trucks	-	-	0.1%	0.9%		0.3%	-	0.8%		0%	0.6%	-	0%	0.4%		0.4%	-	0.59	
	Buses	0	-	13	14	0	27	-	15	8	0	23	-	21	23	0	44	-	g	
	% Buses		-	1.0%	3.3%		1.6%	-	0.5%	1.0%		0.6%	-	10.4%	1.0%		1.8%	-	1.29	
	Bicycles on Road		-	1	1	0	2	-	22	4		26	-	1	15	0	16	-	4	
	% Bicycles on Road	-	-	0.1%	0.2%	0%	0.1%	-	0.8%	0.5%	0%	0.7%	-	0.5%	0.7%	0%	0.7%	-	0.69	
	Pedestrians	-	84	-	-	-	-	80	-	-	-	-	72	-	-	-	-	56		
	% Pedestrians	-	92.3%	-	-	-	-	100%	-	-	-	-	94.7%	-	-	-	-	98.2%		
E	Bicycles on Crosswalk	-	7	-	-	-	-	0	-	-	-	-	4	-	-	-	-	1		
0/ E	Bicycles on Crosswalk	-	7.7%	-	-	-	-	0%	-	-	-	-	5.3%	-	-	-	-	1.8%	1	

*Pedestrians and Bicycles on Crosswalk. L: Left, R: Right, T: Thru, U: U-Turn

Tue Mar 5, 2024

Full Length (7:30 AM-9:30 AM, 2 PM-6 PM) All Classes (Motorcycles, Lights, Single-Unit Trucks, Articulated Trucks, Buses, Pedestrians, Bicycles on Road, Bicycles on Crosswalk) All Movements

ID: 1165115, Location: 48.453484, -123.420602,

Site Code: TIN001108

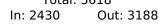


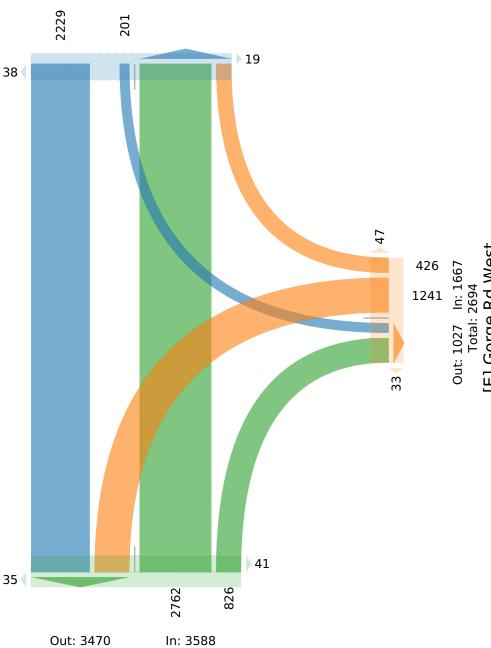
McElhanney

Provided by: McElhanney Kamloops 970 McMaster Way, 310, Kamloops, BC, V2C 6K2, CA

[N] Admirals Rd

Total: 5618





30

Total: 7058

[S] Admirals Rd

Tue Mar 5, 2024
AM Peak (8 AM - 9 AM)
All Classes (Motorcycles, Lights, Single-Unit
Trucks, Articulated Trucks, Buses, Pedestrians,
Bicycles on Road, Bicycles on Crosswalk)
All Movements

ID: 1165115, Location: 48.453484, -123.420602,

Site Code: TIN001108



McElhanney

Provided by: McElhanney Kamloops 970 McMaster Way, 310, Kamloops, BC, V2C 6K2, CA

Leg	Sidewall	,	Gorge R					Admiral		_			Admirals Rd							
Direction	Eastbou	nd	Westbou	ınd				Northbo	und				Southbou							
Time	App	Ped*	L	R	U	App	Ped*	T	R	U	App	Ped*	L	T	U	App	Ped*	Int		
2024-03-05 8:00AM	0	3	28	10	0	38	4	120	38	0	158	2	11	84	0	95	5	29		
8:15AM	0	8	42	9	0	51	3	110	27	0	137	4	10	106	0	116	3	30		
8:30AM	0	9	35	15	0	50	1	115	33	0	148	3	10	126	0	136	13	33		
8:45AM	0	3	33	7	0	40	3	76	40	0	116	2	12	121	0	133	2	28		
Total	0	23	138	41	0	179	11	421	138	0	559	11	43	437	0	480	23	121		
% Approach	-	-	77.1%	22.9%	0%	-	-	75.3%	24.7%	0%	-	-	9.0%	91.0%	0%	-	-			
% Total	0%	-	11.3%	3.4%	0%	14.7%	-	34.6%	11.3%	0%	45.9%	-	3.5%	35.9%	0%	39.4%	-			
PHF	-	-	0.821	0.683	-	0.877	-	0.873	0.863	-	0.881	-	0.896	0.864	-	0.880	-	0.91		
Motorcycles	0	-	0	0	0	0	-	1	0	0	1	-	0	1	0	1	-			
% Motorcycles	-	-	0%	0%	0%	0%	-	0.2%	0%	0%	0.2%	-	0%	0.2%	0%	0.2%	-	0.29		
Lights	0	-	133	32	0	165	-	393	137	0	530	-	37	413	0	450	-	114		
% Lights	-	-	96.4%	78.0%	0%	92.2%	-	93.3%	99.3%	0%	94.8%	-	86.0%	94.5%	0%	93.8%	-	94.09		
Single-Unit Trucks	0	-	1	5	0	6	-	11	0	0	11	-	4	10	0	14	-	3		
% Single-Unit Trucks	-	-	0.7%	12.2%	0%	3.4%	-	2.6%	0%	0%	2.0%	-	9.3%	2.3%	0%	2.9%	-	2.59		
Articulated Trucks	0	-	1	1	0	2	-	9	0	0	9	-	0	4	0	4	-	1		
% Articulated Trucks	-	-	0.7%	2.4%	0%	1.1%	-	2.1%	0%	0%	1.6%	-	0%	0.9%	0%	0.8%	-	1.29		
Buses	0	-	3	3	0	6	-	5	1	0	6	-	2	4	0	6	-	1		
% Buses	-	-	2.2%	7.3%	0%	3.4%	-	1.2%	0.7%	0%	1.1%	-	4.7%	0.9%	0%	1.3%	-	1.5%		
Bicycles on Road	0	-	0	0	0	0	-	2	0	0	2	-	0	5	0	5	-			
% Bicycles on Road	-	-	0%	0%	0%	0%	-	0.5%	0%	0%	0.4%	-	0%	1.1%	0%	1.0%	-	0.6%		
Pedestrians	-	22	-	-	-	-	11	-	-	-	-	11	-	-	-	-	22			
% Pedestrians	-	95.7%	-	-	-	-	100%	-	-	-	-	100%	-	-	-	-	95.7%			
Bicycles on Crosswalk	-	1	-	-	-	-	0	-	-	-	-	0	-	-	-	-	1			
% Bicycles on Crosswalk	-	4.3%	-	-	-	-	0%	-	_	-	_	0%	-	-	-	_	4.3%			

^{*}Pedestrians and Bicycles on Crosswalk. L: Left, R: Right, T: Thru, U: U-Turn

Tue Mar 5, 2024 AM Peak (8 AM

AM Peak (8 AM - 9 AM)

All Classes (Motorcycles, Lights, Single-Unit Trucks, Articulated Trucks, Buses, Pedestrians, Bicycles on Road, Bicycles on Crosswalk) All Movements

ID: 1165115, Location: 48.453484, -123.420602,

Site Code: TIN001108



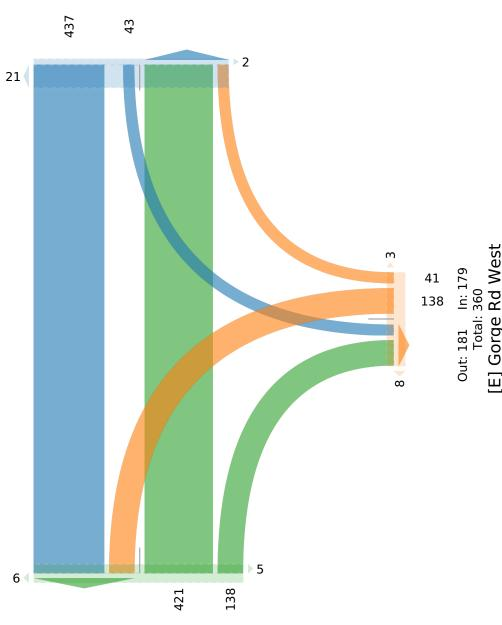
McElhanney

Provided by: McElhanney Kamloops 970 McMaster Way, 310, Kamloops, BC, V2C 6K2, CA

[N] Admirals Rd

Total: 942

In: 480 Out: 462



[W] Sidewalk Only

Out: 575

In: 559

Total: 1134

[S] Admirals Rd

Tue Mar 5, 2024 PM Peak (3:15 PM - 4:15 PM) - Overall Peak Hour All Classes (Motorcycles, Lights, Single-Unit Trucks, Articulated Trucks, Buses, Pedestrians, Bicycles on Road, Bicycles on Crosswalk)

All Movements

ID: 1165115, Location: 48.453484, -123.420602,

Site Code: TIN001108



McElhanney

Provided by: McElhanney Kamloops 970 McMaster Way, 310, Kamloops, BC, V2C 6K2, CA

Leg	Sidewalk	Only	Gorge R	d West				Admirals	Rd				Admirals					
Direction	Eastboun	d	Westbou	ınd				Northbou	ınd				Southbou	ınd				
Time	App	Ped*	L	R	U	App	Ped*	Т	R	U	App	Ped*	L	T	U	App	Ped*	Int
2024-03-05 3:15PM	0	4	72	16	0	88	2	156	47	0	203	4	4	88	0	92	0	383
3:30PM	0	6	71	20	0	91	2	131	35	0	166	2	6	97	0	103	1	360
3:45PM	0	3	65	34	0	99	6	131	27	0	158	3	8	91	0	99	2	356
4:00PM	0	0	56	35	0	91	2	171	37	0	208	2	9	99	0	108	2	407
Total	0	13	264	105	0	369	12	589	146	0	735	11	27	375	0	402	5	1506
% Approach	-	-	71.5%	28.5%	0%	-	-	80.1%	19.9%	0%	-	-	6.7%	93.3%	0%	-	-	
% Total	0%	-	17.5%	7.0%	0%	24.5%	-	39.1%	9.7%	0%	48.8%	-	1.8%	24.9%	0%	26.7%	-	
PHF	-	-	0.917	0.750	-	0.932	-	0.862	0.771	-	0.888	-	0.750	0.944	-	0.928	-	0.927
Motorcycles	0	-	1	0	0	1	-	2	0	0	2	-	0	1	0	1	-	4
% Motorcycles	-	-	0.4%	0%	0%	0.3%	-	0.3%	0%	0%	0.3%	-	0%	0.3%	0%	0.2%	-	0.3%
Lights	0	-	257	99	0	356	-	573	144	0	717	-	22	366	0	388	-	1461
% Lights	-	-	97.3%	94.3%	0%	96.5%	-	97.3%	98.6%	0%	97.6%	-	81.5%	97.6%	0%	96.5%	-	97.0%
Single-Unit Trucks	0	-	3	3	0	6	-	5	0	0	5	-	0	4	0	4	-	15
% Single-Unit Trucks	-	-	1.1%	2.9%	0%	1.6%	-	0.8%	0%	0%	0.7%	-	0%	1.1%	0%	1.0%	-	1.0%
Articulated Trucks	0	-	0	0	0	0	-	1	0	0	1	-	0	0	0	0	-	1
% Articulated Trucks	-	-	0%	0%	0%	0%	-	0.2%	0%	0%	0.1%	-	0%	0%	0%	0%	-	0.1%
Buses	0	-	3	3	0	6	-	2	1	0	3	-	5	3	0	8	-	17
% Buses	-	-	1.1%	2.9%	0%	1.6%	-	0.3%	0.7%	0%	0.4%	-	18.5%	0.8%	0%	2.0%	-	1.1%
Bicycles on Road	0	-	0	0	0	0	-	6	1	0	7	-	0	1	0	1	-	8
% Bicycles on Road	-	-	0%	0%	0%	0%	-	1.0%	0.7%	0%	1.0%	-	0%	0.3%	0%	0.2%	-	0.5%
Pedestrians	-	13	-	-	-	-	12	-	-	-	-	11	-	-	-	-	5	
% Pedestrians	-	100%	-	-	-	-	100%	-	-	-	-	100%	-	-	-	-	100%	
Bicycles on Crosswalk	-	0	-	-	-	-	0	-	-	-	-	0	-	-	-	-	0	
% Bicycles on Crosswalk	-	0%	-	-	-	-	0%	-	-	-	-	0%	-	-	-	-	0%	

^{*}Pedestrians and Bicycles on Crosswalk. L: Left, R: Right, T: Thru, U: U-Turn

Tue Mar 5, 2024

PM Peak (3:15 PM - 4:15 PM) - Overall Peak Hour All Classes (Motorcycles, Lights, Single-Unit Trucks, Articulated Trucks, Buses, Pedestrians, Bicycles on Road, Bicycles on Crosswalk) All Movements

ID: 1165115, Location: 48.453484, -123.420602,

Μ

Site Code: TIN001108



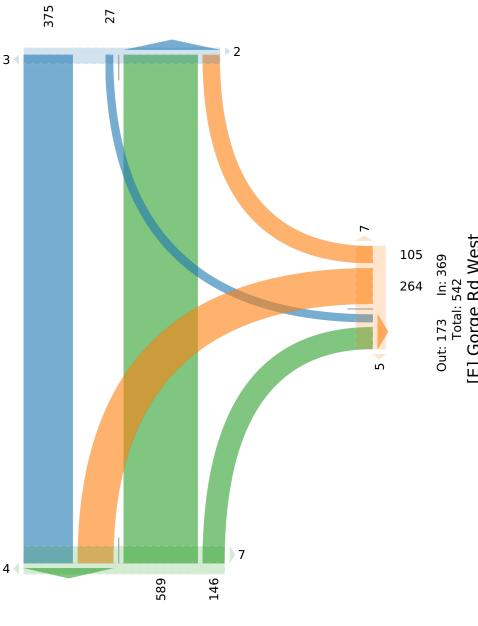
McElhanney

Provided by: McElhanney Kamloops 970 McMaster Way, 310, Kamloops, BC, V2C 6K2, CA

[N] Admirals Rd

Total: 1096

In: 402 Out: 694



Out: 639

In: 735

Total: 1374 [S] Admirals Rd

[W] Sidewalk Only